


Viewpoint Location Plan Baseline Panorama (90° View) Scale: 1:340,000

Viewpoint Location Plan (53.5° View) Scale: 1:50,000

	Sse		
	Renewables		
	PART OF *SLR		
Key			
$\odot$	Viewpoint		
	Proposed Turbines		
	Site Boundary		
	5km Radii		
	20km Detailed LVIA Study Area		
120	45km Study Area		
Cumu	lative Wind Farms:		
	Operational		
	Consented		
•	Appeal / Application		
	Scoping		
	Panorama and Wireline (90°HFOV)		
	Photomontage and Wireline (53.5°HFOV)		
	Tip Zone of Theoretical Visbility Bare Earth		
No of	Blade Tips Theoretically Visible		
	1-3		
	4-6		
	7-9		
	10-12		
@ A3	Ň		
	Figure 5.26a		
Viewpoint Plan - VP 10			
	A827 near Fearnan		
	Glentarken Wind Farm EIAR 2024		

Contains OS data © Crown copyright and database right (2024). © Crown copyright and database rights 2024 Ord



**OS reference:** 272071 E 744377 N Eye level: 110.8 mAOD Direction of view: 201 Nearest turbine: 15.31 km

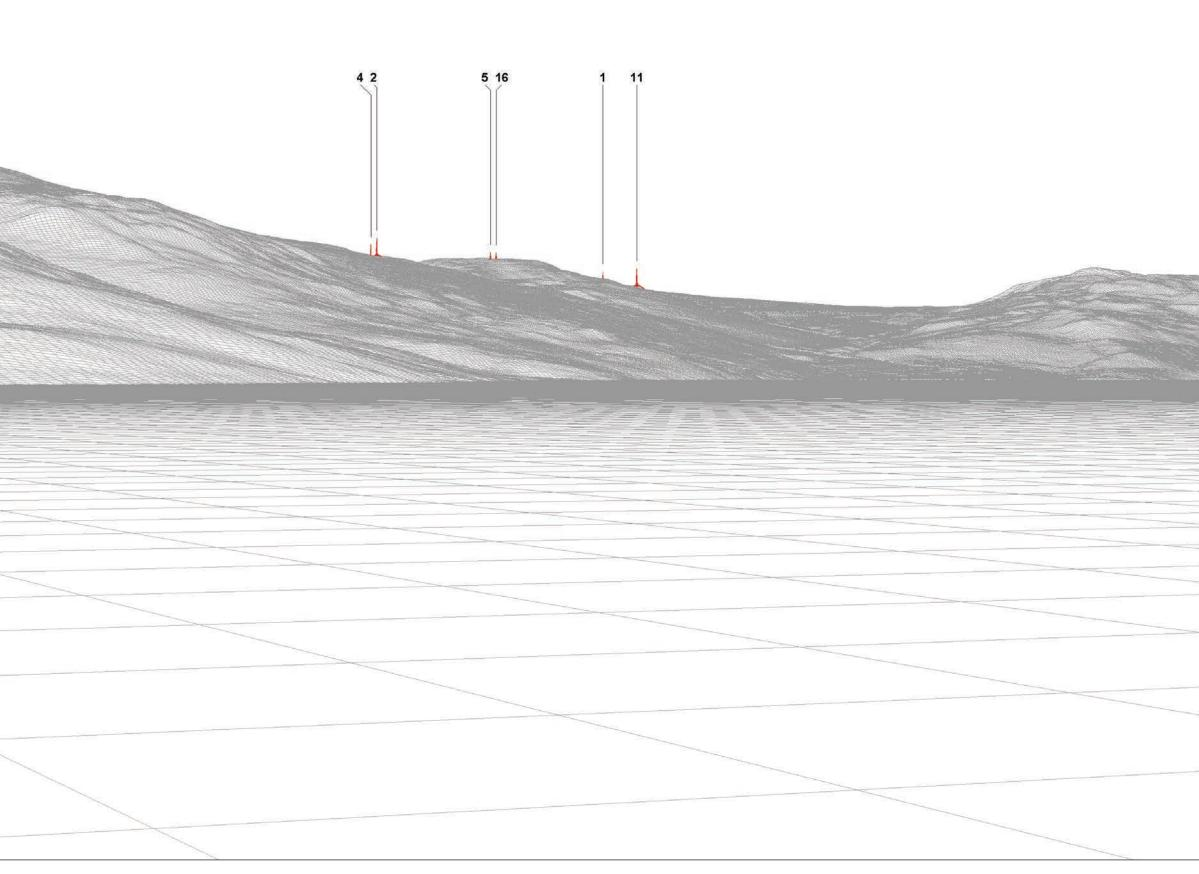
Paper size:

Horizontal field of view: 90 (cylindrical projection) Principal distance: 522 mm 841 x 297 mm (half A1) Correct printed image size: 820 x 130 mm

Camera:Canon EOS 6D Mark IILens:Canon EF 50mm f/1.4Camera height:1.5 m Date and time: 02.05.2024 18:26

Figure: 5.26b Viewpoint 10: A827 near Fearnan Glentarken Crown copyright, All rights reserved (2024). Licence number 0100031673


<b>OS reference:</b> 272071 E 744377 N	Horizontal field of view:	53.5 (planar projection)	Camera:	Canon EOS 6D Mark II	
Wireline drawing					
/					
			<u> </u>		



and the second sec
and the second
View flat at a comfortable arm's length
View flat at a comfortable arm's length

Figure: 5.26c Viewpoint 10: A827 near Fearnan Glentarken

Crown copyright, All rights reserved (2024). Licence number 0100031673



 OS reference:
 272071 E 744377 N

 Eye level:
 110.8 mAOD


 Direction of view:
 201

 Nearest turbine:
 15.31 km

Horizontal field of view:53.5 (planar projection)Principal distance:812.5 mmPaper size:841 x 297 mm (half A1)Correct printed image size:820 x 260 mm

Camera:Canon EOS 6D Mark IILens:Canon EF 50mm f/1.4Camera height:1.5 mDate and time:02.05.2024 18:26

Figure: 5.26d Viewpoint 10: A827 near Fearnan Glentarken Crown copyright, All rights reserved (2024). Licence number 0100031673



 OS reference:
 272071 E 744377 N

 Eye level:
 110.8 mAOD


 Direction of view:
 201

 Nearest turbine:
 15.31 km

Horizontal field of view:53.5 (planar projection)Principal distance:812.5 mmPaper size:841 x 297 mm (half A1)Correct printed image size:820 x 260 mm

Camera:Canon EOS 6D Mark IILens:Canon EF 50mm f/1.4Camera height:1.5 mDate and time:02.05.2024 18:26

Figure: 5.26e Viewpoint 10: A827 near Fearnan Glentarken Crown copyright, All rights reserved (2024). Licence number 0100031673



 OS reference:
 272071 E 744377 N

 Eye level:
 110.8 mAOD

 Direction of view:
 201

 Nearest turbine:
 15.31 km

Horizontal field of view:53.5 (planar projection)Principal distance:812.5 mm Paper size: Correct printed image size: 820 x 260 mm

812.5 mm 841 x 297 mm (half A1)

Camera:Canon EOS 6D Mark IILens:Canon EF 50mm f/1.4Camera height:1.5 m

Date and time: 13/09/2024, 06:16

View flat at a comfortable arm's length

Figure: 5.26f Viewpoint 10: A827 near Fearnan Glentarken Crown copyright, All rights reserved (2024). Licence number 0100031673

Photomontage: Proposed Development (200cd Reduced Aviation Lighting Scheme)


**OS reference:** 272071 E 744377 N Eye level: 110.8 mAOD Direction of view: 201 Nearest turbine: 15.31 km

Horizontal field of view: 53.5 (planar projection) Principal distance: Paper size: Correct printed image size: 820 x 260 mm

812.5 mm 841 x 297 mm (half A1)

Camera: Lens: Camera height: 1.5 m Date and time: 13/09/2024, 06:16

Canon EOS 6D Mark II Canon EF 50mm f/1.4



View flat at a comfortable arm's length

Figure: 5.26g Viewpoint 10: A827 near Fearnan Glentarken Crown copyright, All rights reserved (2024). Licence number 0100031673

Photomontage: Proposed Development (2000cd Reduced Aviation Lighting Scheme)


**OS reference:** 272071 E 744377 N Eye level: 110.8 mAOD Direction of view: 201 Nearest turbine: 15.31 km

Horizontal field of view: 53.5 (planar projection) Principal distance: Paper size: Correct printed image size: 820 x 260 mm

812.5 mm 841 x 297 mm (half A1)

Camera: Lens: Camera height: 1.5 m Date and time: 13/09/2024, 06:16

Canon EOS 6D Mark II Canon EF 50mm f/1.4



View flat at a comfortable arm's length

Figure: 5.26h Viewpoint 10: A827 near Fearnan Glentarken Crown copyright, All rights reserved (2024). Licence number 0100031673